<u>Climate Change & Ecological Surprises:</u> Recent Observations from California's "Lost" North Coast

William Sydeman, Marisol Garcia-Reyes, Jeff Dorman North Coast Collaborative, Farallon Institute,

Petaluma, CA



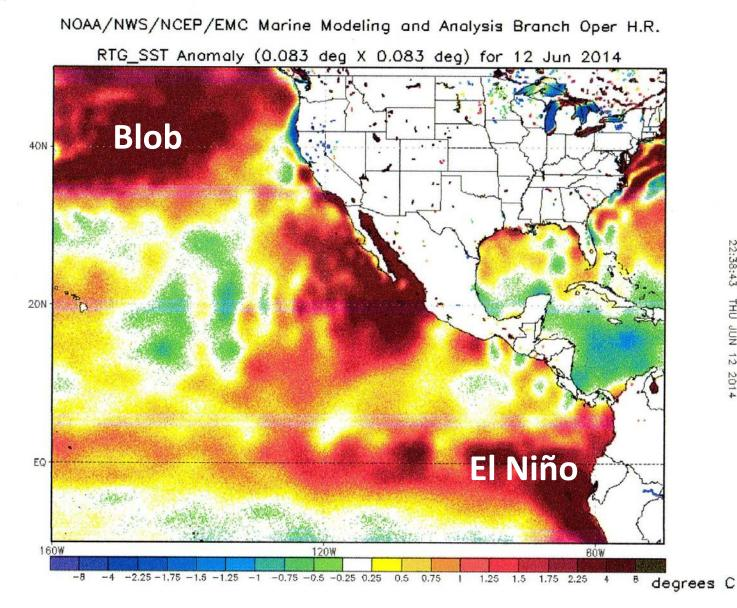
www.faralloninstitute.org



Presentation to the GFNMS Climate Change Summit 17 May 2016, San Francisco, CA past 3+ years: <u>unprecedented</u> climate variability & impacts on the local marine environment, ecosystem, and coastal communities

What happened? Large Scale

June 2014: Perfect 'Climate' Storm

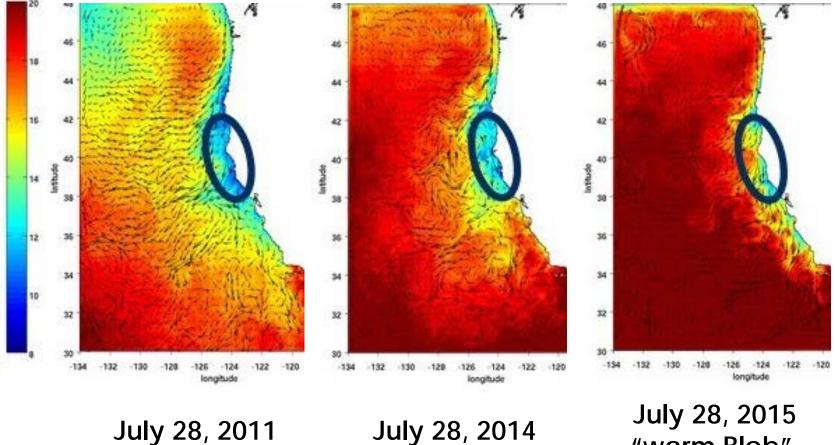


22:38:43 THU JUN 12 2014 Consequences? Locally

Upwelling Winds, May 2014, Mendocino Head



Habitat Compression



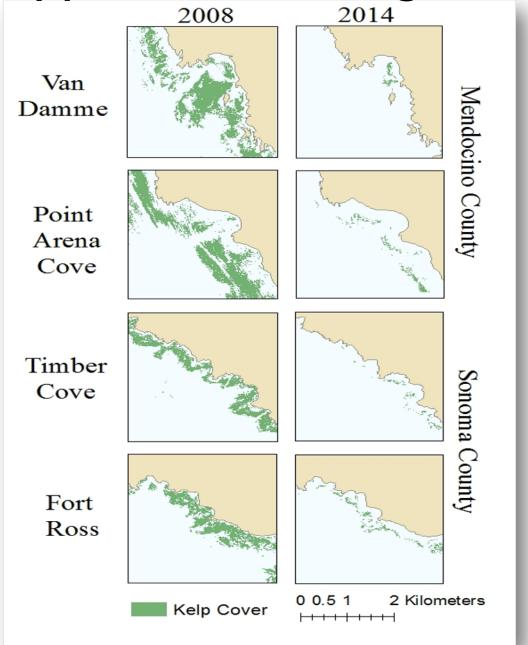
Normal conditions

July 28, 2014 "warm Blob" July 28, 2015 "warm Blob" + strong El Niño Fall 2014/Winter 2015: ~ <u>100,000</u> auklets died from northern California to Washington State



UW/COASST, GFNMS/Beachwatch, and MBNMS/BeachCombers Surveys

Disappearance of Biogenic Habitat



CDFW Surveys

"Tropicalization of the Ecosystem"

Cook's petrel (from South Pacific)


Yellowfin tuna

Farallon Institute Surveys

It's easy to see big animals

What about the small stuff?

Pseudo-nitzschia spp.




like it warm and nutrientrich, as would be provided by upwelling

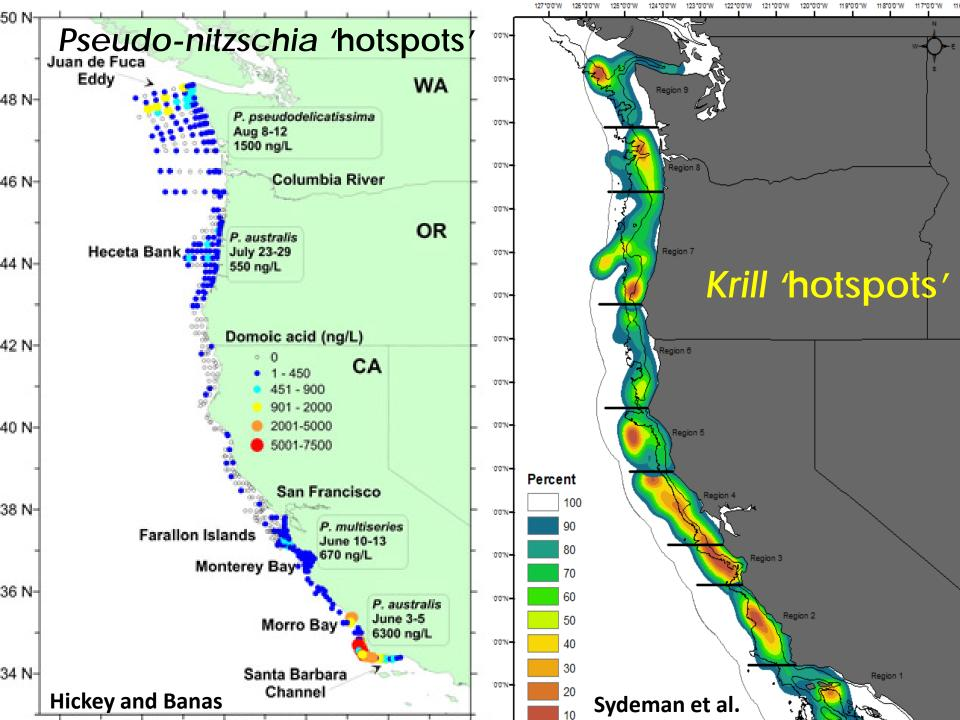
Thanks to Raphe Kudela/UCSC for explaining this story!

High levels of toxins (domoic acid) in clams and crabs = fisheries closures, 2015-2016

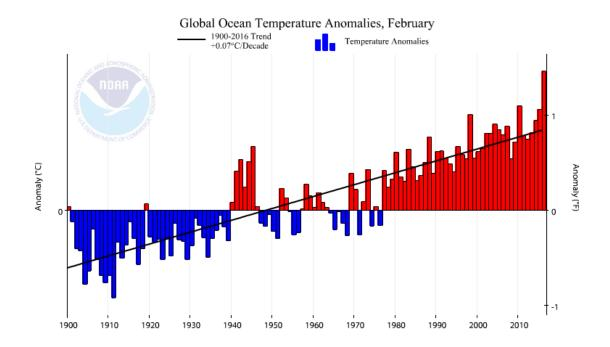






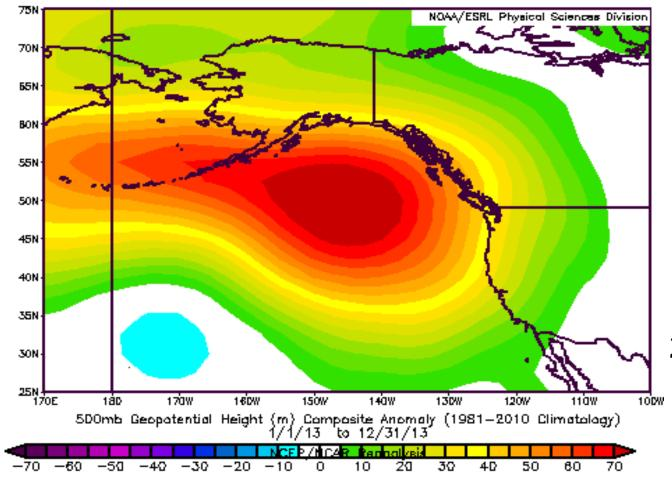


is it Anthropogenic Global Warming?

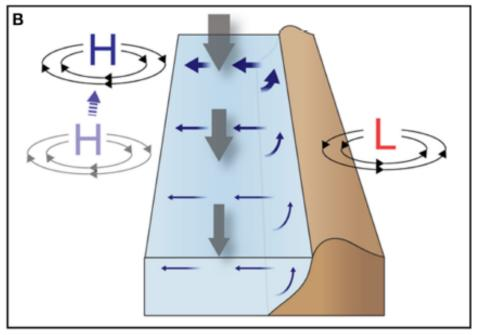


What Caused The Blob to Form?

North Pacific High shifted pole-ward, blocking storms, limiting cooling

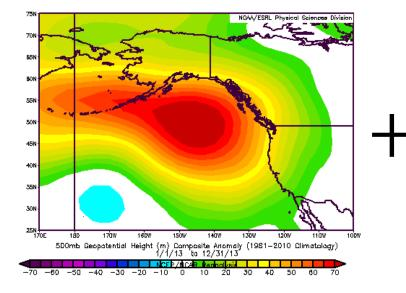


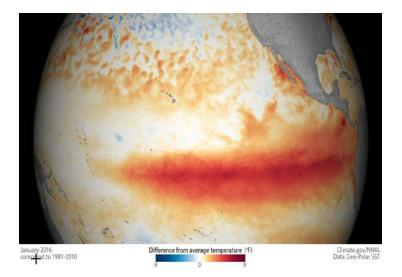
Blocking High also accounts for the <u>drought</u> (winters 2013, 2014, and 2015) Prediction from IPCC Models: <u>Poleward Shifts of</u> <u>Oceanic High</u> <u>Pressure Systems</u> Observed here (NP High) and off South Africa (SA High) -- similar upwelling ecosystems)



Garcia-Reyes et al. 2016 Front. Mar. Sci.

Summary

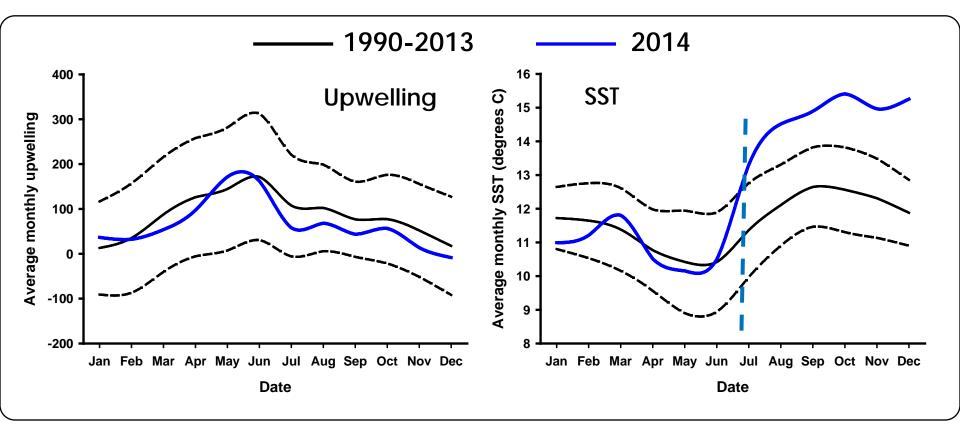




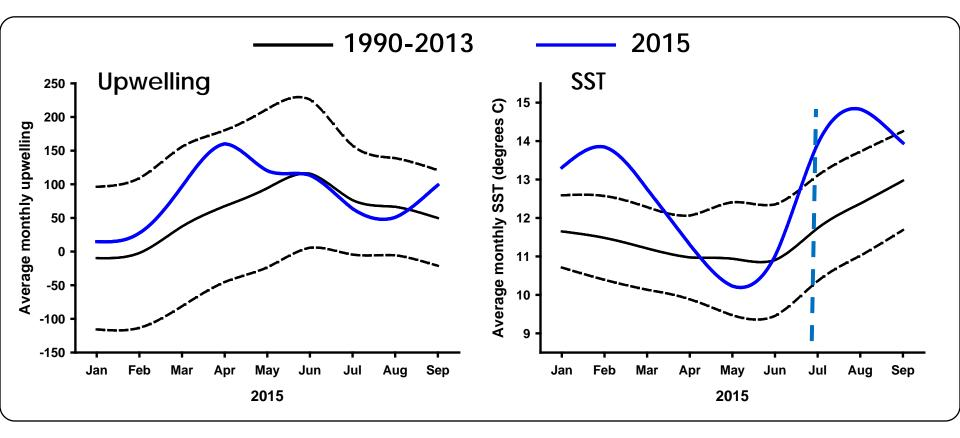


<u>SURPRISES. NO ANALOG</u> <u>ECOSYSTEM</u>: Unprecedented redistributions, mortality events, toxicity, and socioeconomic impacts (fisheries closures).

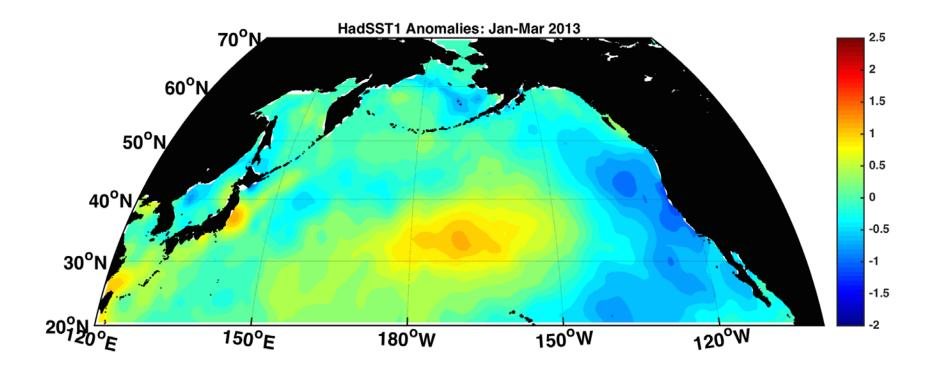
Upwelling 'Normal', SST Elevated, 2014



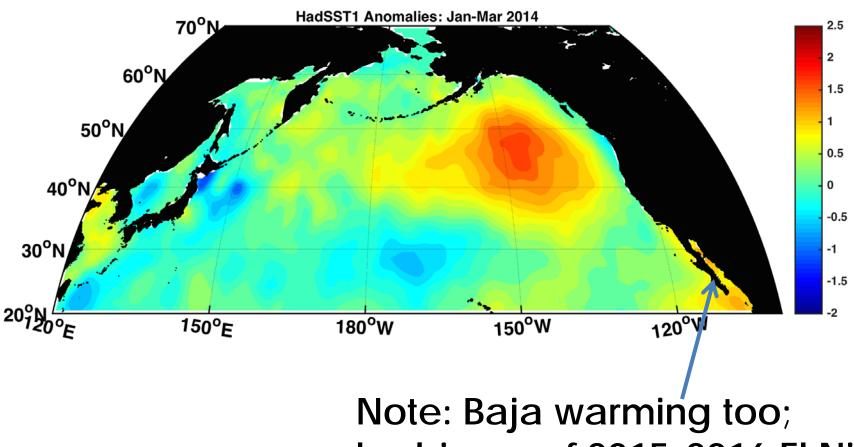
Upwelling 'Normal', SST Elevated, 2015



Winter 2013: NE Pacific is very cold; record upwelling along North Coast



Winter 2014: Emergence of the 'Blob'



harbinger of 2015-2016 El Niño

Winter 2015: NE Pacific is very warm; morphing of Blob and ENSO

